
Slides Threaten Point Cabrillo Drive







2024 Slide (Road View)









Introduction

- Location
- Who is Affected?
- Why is this important?
 - Public Safety
 - Economic Impacts
 - Timeframe to resolve the problem
 - Funding

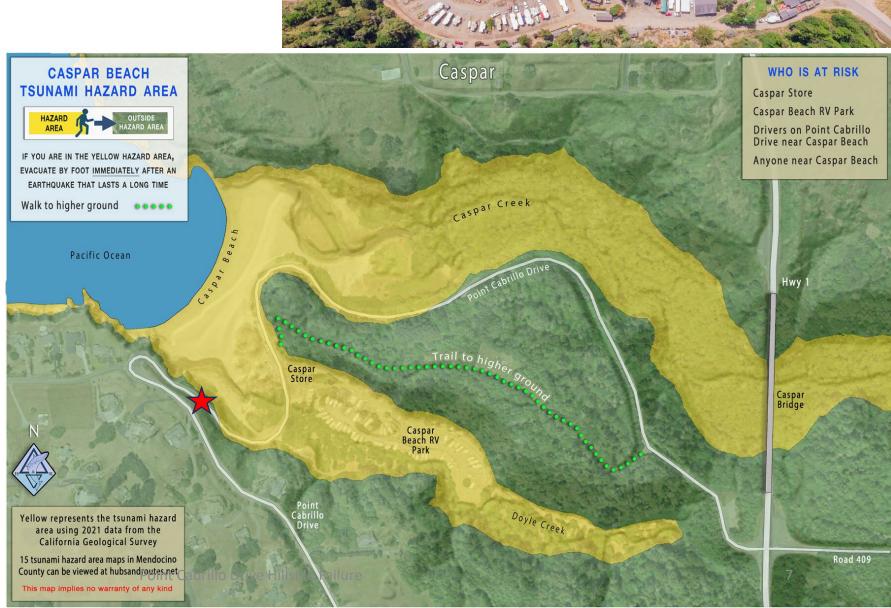
Who is affected

- Over 300 households along Point Cabrillo Drive, 120 site campground at Caspar Beach and 25-30 active vacation rentals.
- Tradesmen, School and County Buses, Fuel and other delivery services.
- We have a Petition with 88 signatures urging the county to urgently address this problem.

Why is this important

Public Safety: *Tsunami Risk*

- Campground and Beach area with parking are all in the Tsunami zone.
- Other Risks: Tsunami, Fires, Earthquakes, Fallen trees and power lines
- A Tsunami occurring in Oregon could reach our area in 15-30 minutes.
- Similarly, an Alaskan Tsunami could reach us is 2-3 hours
- Fires and storms could block either of existing exits onto Hwy
- Two alternate emergency escape routes onto Hwy 1 must be maintained.



Why is this important: Cliff Failure next to Point Cabrillo Drive



Why is this important to fund Planning Grant

Economic Impact

- Number of businesses rely on convenient road access.
- Campground
- Point Cabrillo State Park
- Limited Agriculture businesses
- Trades people/businesses servicing local residents
- School buses

o Timing?

- What is the timeline for resolving this project?
- We consider this a very urgent issue.
- What happens if there is a disaster before we have resolution?

Funding

- Climate Adaption Grant application submitted --thanks to Don Gjerde, Bernie Norvelle, Ted Williams and others to fund a planning process
 - Select and hire appropriate consultants.
 - Identify options with public comment.
 - Conduct engineering surveys
 - Develop preliminary budgets for each option.
 - Develop preliminary outline workplans/schedule for next steps